FORM B - BUILDING

MASSACHUSETTS HISTORICAL COMMISSION Office of the Secretary, State House, Boston



4. Map. Draw sketch of building location in relation to nearest cross streets and other buildings. Indicate north.

.eq
#65 Robination
Q. 1880
Acton Rd. Rt. 27

DO NOT WRITE USGS Quadrant	IN	THIS	SPACE
MHC Photo no.			

In Area no.	Form no.
	66

1.	Town Chelmsford				
	Address 195 Robin Hill Road				
	Name Eli P. Parker House				
	Present use residence				
	single family				
	Present owner William W. Riley				
3.	Description:				
Date ca 1840 Real estate valuation list SourceDeeds; Mrs. Grace Harris					
	Style Federal				
	Architect				
	Exterior wall fabric clapboard				
	Outbuildings (describe) none				
	Other features Wide boards in area				
	between house & attached barn				
	1 working fireplace - rear chimney				
	Altered see attached Date 1902-03				
	Moved no Date				
5.	Lot size: 40,000 sq. ft. One acre or less x Over one acre				
	Approximate frontage 164.23 feet				
	Approximate distance of building from street				
	ca 25 feet				
6.	Recorded by Jane B. Drury				
	Organization Chelmsford Hist. Commission				
	Date December 29, 1977				

(over)

7.	Original owner (if known) Eli Packard Parker (b. ca 1848 - d. 1898)
	Original use residence
	Subsequent uses (if any) and dates
8.	Themes (check as many as applicable)
	Aboriginal Conservation Recreation Agricultural Education Religion Architectural Exploration/ Science/ The Arts settlement invention Commerce Industry Social/ Communication Military humanitarian Community development x Political Transportation
9.	Historical significance (include explanation of themes checked above)
	Eli P. Parker (also known as Packard Parker), a housewright and carpenter, probably purchased the land in South Chelmsford in Feb. 1836 from Jeptha Parker. He first built a workshop, where the "children on their way home from school would stop by to chat and watch him work." In Jan. 1840 he married Nancy B. Pierce; he probably built the house about this time. Eli P. and Nancy remained in the house until his death in 1898, when ownership passed to son Newell E. Parker, who died just 2 years later. Newell E. was a selectman from 1891 through 1896 and was a carpenter like his father; he increased by 1 story the old houses at 11 Maple Rd. (#69) and 305 Acton Rd. (#67). The property remained under Parker ownership until 1964.
10	. Bibliography and/or references (such as local histories, deeds, assessor's records,
10	early maps, etc.)
	1831, 1856, 1875, 1889 maps & atlases Mrs. Grace Byam Parker Harris (b. 1874, wife of builder's grandson) Mrs. Harriet Parkhurst Battles (bp. 1818, lived at 147 Robin Hill Rd.(#104)) Bradley R. Parker (great-great-grandson of builder) Chelmsford Assessors' records, tax/real estate valuation lists Middlesex North District Registry of Deeds: B.13,p.426; B.318,p.550; Plan B. 104, plan 144 Chelmsford Directory: 1898, 1915/16, 1922

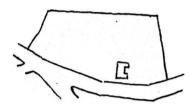
MASSACHUSETTS HISTORICAL COMMISSION Office of the Secretary, Boston

Community:	Form No:
Chelmsford	66
Property Name:Eli P. Pa	rker House

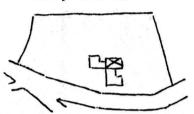
Indicate each item on inventory form which is being continued below.

3. Altered

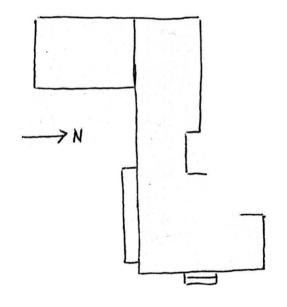
1875 Beers Atlas

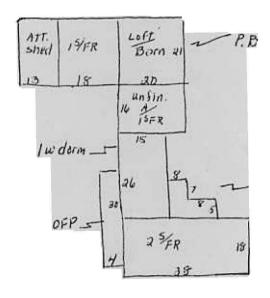


1889 Atlas



Revaluation card 1971





scale 1"= 30'

INVENTORY FORM CONTINUATION SHEET

MASSACHUSETTS HISTORICAL COMMISSION Office of the Secretary, Boston

Community: Chelmsford		Form	No:
Property Name:Eli P.	Par	rker	House

Indicate each item on inventory form which is being continued below.

- 3. Altered
 - 1. Bradley R. Parker:
 1902 & 1903 first extensive changes
 Barn was once larger
 Major changes have taken place since 1964 (but no building permits
 have been issued. & these are required for "structural changes")
 - 2. Mrs. Grace Byam Parker Harris (1874 1974):
 "Since 1964 changes have been made, and as a lady remarked who as a child used to come there often to play, it can't be imagined what the pretty and neat Packard Parker place looked like."

"The front part was built with the extra large double door opening - each door had very pretty glass panels in the upper half. The glass panels having been made in the glass factory of Chelmsford (1977 - Middlesex Village, Lowell). These doors opened wide on to very pretty long cut stone steps, down the walk to the gate, for there was a fence made of up & down narrow slats to each corner of the house painted white as was the house. The barn & carriage house have been changed, and the original house changed. In fact, there has been a change of grounds & house every few years."

195 Robin Hill Road Middlesex North Døstrict Registry of Deeds

Book 1775, pg	513	11/10/1966	Paula Olsen to William H. & Dorothy A. Riley Lot A - 40,000 sq. ft. & buildings thereon
Book 1640, pg	g. 152	3/11/1964	Royce M. & Mad g e B. Parker to G. Gordon & Paula Olsen land & buildings
Book 1393, pa	g. 500	6/26/1947	Grace M. Harris (Grace E.M. Parker) to Royce M. & Madge B. Parker 1.5 acres & buildings thereon
Book 590, pg	g. 431	5/15/1918	Edgar R. Parker, Denver, Col., to Grace E.M. Parker, Denver, Col. 2 acres & buildings thereon
Book 340, pg	g. 476	3/ 1/1902 Correction Deed (for Bk.318,p.549)	Charles W. Parker, Boston, to Edgar R. Parker & Emma R. George 2 acres & buildings thereon \frac{1}{2} part
Book 318, pg	g. 550	11/12/1898	Newell E. Parker to Charles W. Parker, Boston 2 acres & buildings thereon $\frac{1}{2}$ part of homestead of father, Eli P. Parker.
Book 318, pg	g. 549	7/8/1898	Charles W. Parker, Boston, to Newell E. Parker ½ of Eli P. Parker's estate

Lowell Daily Courier

July 1, 1903

South Chelmsford

At the home of Mr. and Mrs. George P. Mansfield, a quiet but pretty home wedding was held Tuesday morning at 10 o'clock when their daughter, Grace Elma, was united in marriage to Edgar Royce Parker. The couple will make their home in the village.

1831 map: no

1856 map: E.P. Parker

1875 Beers Atlas: E.P. Parker

1889 map: E.P. Parker

Letter from Mrs. Grace Harris, age 97, March 1972:

The Packard Parker house in South village - history

The young man Packard Parker, by trade a carpenter, bought a tract of land on Robin's Hill Rd. in the village 1836. He first built a work shop - where he could come every day to work. It was said that children on way home from school would stop by to chat and watch Packard work. Later he built a barn and house: the front part was built with the extra large double door opening - each door had a very pretty glass panels in upper half. The glass panels having been made in the glass factory of Chelmsford. These doors opened wide on to very pretty long cut stone steps, down the walk out the gate, for there was a fence made of up & down narrow slats to each corner of the house painted white as was the house. The barn and carriage house have been changed, and the original house changed. In fact, there has been a change of grounds and house every few years. In 1964 the great grandson living there sold. Since then changes have been made so it can't be imagined what the pretty and neat Packard Parker place looked like. As a lady remarked who as a child used to come there often to play with the children.

Once a visitor remarked about the very wide boards in a shedway and closet. There was a large and pretty hood over the front door.

Notes added by Mrs. Harris' grandson, Bradley R. Parker:
1. Packard Parker's full name was Eli Packard Parker.

- He died in 1898, aged 86, in the house.
- 2. Married Nancy B. Pierce in 1840.
- 2. Other owners (of the same family) were Newell E. Parker (1841-1900), Edgar R. Parker (1871-1918), and Royce M. Parker (1904-
- 3. The first extensive changes were made in 1902 and 1903.
- 4. Other major changes have taken place since 1964.
- 5. The wide boards are found in the toilet area between house and barn.
- 6. Barn was once larger. Windmill was in field.

Letter from Mrs. Grace Harris, March 30, 1972:

I was thinking I'd write you about that story of the children stopping at Packard Parker's - is not a story I heard but was told me by Mrs. Harriet Parkhurst Battles, who was one of the children. She was daughter of Rev. John Parkhurst and lived at the house now owned by Mr. Henry Piontefract on Robin Hill Road (147 Robin Hill Rd.), and came from the brick school house on roctor Rd. now where Forrest Philbrook now lives. So you see that it is not a hand down but a new 1900+ story. Mrs. Battles was 90 yrs. old and of course an old woman. I've forgotten when she died so could not pin point the date of telling it to me. I wanted to write this before but shortened it for history by saying "it is said."

"Chelmsford Vital Statistics to 1850"

Parkhurst, Harriot Lucretia, dau. John and Surviah, bp. Nov. 21, 1818.



195 Robin Hill Road 8/28/2004 F. Merriam

