




Path of destruction from Crystal Lake with Route 3 in upper right

4/4/1970 John A Goodwin







Next to Sony Brook line railbed 4/4/1970 John A Goodwin







4/4/1970 John A Goodwin





Stony Brook railbed looking toward Route 3 overpass 4/4/1970 John A Goodwin





Walking toward Princeton Street 4/4/1970 John A Goodwin

