FORM B - BUILDING

MASSACHUSETTS HISTORICAL COMMISSION Office of the Secretary, State House, Boston

	_	
2.		
	THE STATE OF THE PARTY OF THE P	797
	AL ALL ALL ALL ALL ALL ALL ALL ALL ALL	

4 Map. Draw sketch of building location in relation to nearest cross streets and other buildings. Indicate north.

NE		Edwards A
\		Edwar
	Middlesex	STreeT

DO NOT WRITE IN THIS SPACE USGS Quadrant
MHC Photo no.

(over)

In Area no.	Form no.
North	
Chelmsford	122

1.	Town Chelmsford		
	Address 54 Middlesex Street		
	Name Britton/Woodward House		
	Present use residence		
	Present owner Bruce H. & Bernard V. Clark Description:		
3.			
	Date 1844		
	Source deed; tax records		
	Style cape		
	Architect		
	Exterior wall fabric siding		
	Outbuildings (describe) none		
/	Other features		
ve:			
,			
	Altered see attached / Date		
	Moved no Date		
5.	Lot size:		
	19,223 sq. ft. One acre or less x Over one acre		
	Approximate frontage 122.15 feet		
	Approximate distance of building from street		
	ca 30 feet		
6.	Recorded by Jane B. Drury		
	Organization Chelmsford Historical Commissio		
	Date January 23, 1984		

7.	Original owner (if known)	Jared B. Britton			
	Original use	residence			1
	Subsequent uses (if any) and dates				
8.	Themes (check as many as applicable	le)			
	Aboriginal Agricultural Architectural The Arts Commerce Communication	Conservation Education Exploration/ settlement Industry Military	Recreation Religion Science/ invention Social/ humanitari	i an	

Political

humanitarian

Transportation

9. Historical significance (include explanation of themes checked above)

Community development

During the early 1840s, Lincoln Drake, the Easton and North Chelmsford iron founder, was sub-dividing and selling off "house lots" to some of his employees. In December 1843 Jared B. Britton, a moulder, purchased one of these lots, and his house was built the following year. He too was from Easton, but he had moved to North Chelmsford and in 1838 married an Easton girl, Keziah Dean. After living in the house for 37 years, Jared died of heart disease in 1881, and the next year his widow sold the property to Lucy and Horace Watson Woodward. The latter, a grocer, soon succumbed to pneumonia, and his widow remained here until her own death in 1901. For the next 28 years, the house was owned by the large mill owner, George C. Moore, and his successor, the United States Worsted Company, and the dwelling was rented out. Between 1930-1979 it was the home of John W. Dixon, an electrician, and his family. In common with many North Chelmsford houses, this has been the residence of blue collar workers through-out it's entire history.

10. Bibliography and/or references (such as local histories, deeds, assessor's records, early maps, etc.).

1856 Wallings Map; 1875 Beers Atlas; 1889 Walker Atlas; 1893 No. Chelmsford Drawing by Geo. E. Norris, Brockton

Middlesex No. Dist. Reg. Deeds: Bk. 15, pg. 263 (1843); Plan Bk. 55, plan 7 (1930) Chelmsford Vital Records, Assessors' Records, Building Inspector's Records, Tax/Real Estate Valuation Records 1853, 1844, 1873, 1918

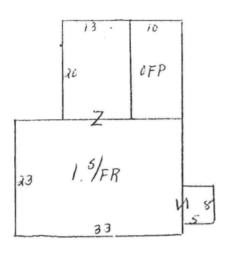
Register of Voters List, 1877-1883; Vital Records to 1855 Chelmsford Street Directories: 1898/99, 1945, 1946, 1950, 1970 Bruce H. Clark

INVENTORY FORM CONTINUATION SHEET

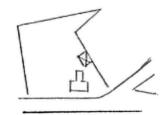
MASSACHUSETTS HISTORICAL COMMISSION Office of the Secretary, Boston

Community:	Form No:
Chelmsford	122
Property Name:Britton/Woo	odward House

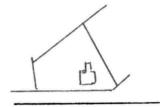
Indicate each item on inventory form which is being continued below.



9/23/1970 Revaluation sheet



1889 Walker Atlas



1875 Beers Atlas

Ell porch:

added between 1893 - 1930

Bow window:

added before 1893

Attached barn -

right rear of ell

added 1873 removed 1918

Summer of 1980:

"Masonite" siding put on porch - at right rear

flat roof replaced by pitched roof

54 Middlesex Street

Bk. 2401, pg. 269	12/21/1979	Estate of Catherine A. Dixon to Bruce H. & Bernard V. Clark \$38,000 19,223 sq. ft. & buildings Lot 14 - 1930 plan
Bk. 791, pg. 471	6/14/1930	U.S. Worsted Corp. to John W. & Catherine A. Dixon \$2850 19,223 sq. ft. & buildings Lot 14 - 1930 plan reserving: right of way
Bk. 676, pg. 515	1/13/1923	U.S. Worsted Company to U.S. Worsted Corporation
Bk. 587, pg. 492	5/15/1918	George C. Moore to U.S. Worsted Company
Bk. 338, pg. 149	11/11/1901	John F. Johnson, Malden, to George C. Moore, North Chelmsford 23,440 sq. ft. & buildings
Middlesex Probate Docket #55294	1901	Estate of Lucy Woodward to John F. Johnson
Bk. 155, pg. 60	5/29/1882	Keziah Britton, widow, to Lucy Woodward \$2000 19,354 sq. ft. & buildings
Middlesex Probate Docket #12263	1881	Estate of Jared B. Britton to Keziah Britton, widow
North: Bk. 15, pg.263 South: Bk.439, pg. 80	12/09/1843	Lincoln Drake, Easton, to Jared B. Britton, North Chelmsford \$61.31 13,354 for house lot



View from roof of Silesia Mill, 54 Middlesex Street of far right

Coutesy of Richard O. Lahue





54 Middlesex Street 8/22/2004 F. Merriam

