#### FORM B - BUILDING

MASSACHUSETTS HISTORICAL COMMISSION MASSACHUSETTS ARCHIVES BUILDING 220 MORRISSEY BOULEVARD BOSTON, MASSACHUSETTS 02125

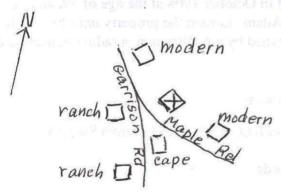
Photograph

(3" x 3" or 3-1/2" x 5" black and white only) Label photo on back with town and property address. Record film roll and negative numbers here on the form. Staple photo to left side of form over this space. Attach additional photos to continuation sheets.

Roll	Negative(s)		
	100		

Sketch Map

Draw a map showing the building's location in relation to the nearest cross streets and/or major natural features. Show all buildings between inventoried building and nearest intersection or natural feature. Label streets including route numbers, if any. Circle and number the inventoried building. Indicate north.



Recorded by Jane B. Drury

Organization for Chelmsford Historical Commission

Date (month / year) August 2004

Assessor's Number	USGS Quad	Area(s)	Form Number
116/428/12	Westford		112
Town Chelmsfor		) South	n Chelmsford
Address 45 Map	le Rd.		
Historic Name	Sweetser/Fletc	her Hou	se
Uses: Present	1 family reside	ence	
Original	1 family resid	lence	
Date of Construc	ction spring	1898	
Source tax record	ds, deed bk. 2	96, pg. 4	151
Style/Form V	ictorian		
Architect/Builde			
Exterior Materia	d: d:		
Foundation g			
Wall/Trim woo	d clapboards		
Roof gable to fr	ont		
Outbuildings/See barn 20 ft. x 40 shed	condary Struc	ctures	
Major Alteration 1981 additions o			
Condition go	ood		

Conditio	n g	ood	
Moved	no no	☐ yes	Date
Acreage	44,455	sq. ft	
Setting	rural/re	sidential	350

### **BUILDING FORM**

ARCHITECTURAL DESCRIPTION Describe architectural features. Evaluate the	PARTIA		ldings within the community.	
This is a typical working family hous	se of Chelmsford of its per	riod (Victorian).		
HISTORICAL NARRATIVE Discuss the history of the building. Explain owners/occupants played within the commun		state) history. Include	uses of the building, and the ro	ole(s) the
The first owner of this house was Lor Maria Spaulding, a Chelmsford native Mass. Reg. E. Maria died Dec. 1904, believed to have returned to Chelmsford. That cemetery is located (Vose) & Benjamin Fletcher. He had come there from NH. Benjamin had Regt. Inf. NJ Vols. He was transferred 1865. Benjamin and Lucinda celebrate of Westford. He died in South Chelm daughters sold the property at 45 Mag his widow, Effie, remained there until a retired police officer, who lives the	ve. Lorenzo had served in the and the following year Lorenzo, and he and both his very displayed and he and both his very displayed to the Invalid Corps in Stated their 50 <sup>th</sup> wedding and ansford November 1906. Shaple Rd. a year later. Charlil 1930. Since then it has been a farmer and deacons also served in the Civil Wed to the Invalid Corps in Stated their 50 <sup>th</sup> wedding and a stated their 50 <sup>th</sup> wedding a stated their 50 <sup>th</sup> wedding at 50 <sup>th</sup> wedding a stated their 50 <sup>th</sup> weddi	the Civil War, having orenzo sold the house vives are buried in Rd. The second own of the church in War, mustered in Sept. 1863 and disclusiversary in 1902, whe died in October 1 les L. Adams farme	ng enlisted 18 Aug. 1862 se and moved to Malden. Heart Pond Cemetery in Ster and resident were Lucivestford for many years, has a private in Conarged at Fort Munroe Sephile living in the Parkery 908 at the age of 79, and d the property until his de	in the 35 <sup>th</sup> He is South inda aving b. G, 13 <sup>th</sup> pt. 18, rille section her eath, but
BIBLIOGRAPHY and/or REFER	ENCES see con	tinuation sheet		
Middlesex North District Registry of Chelmsford Street Directories	Deeds, Bk. 296, pg. 451,	Benjamin O. Robbi	ns to Lorenzo Sweetser	
Chelmsford Assessors records; tax re Westford Days, compiled by Marilyn		's records		
Unidentified newspaper article, Nov.	25, 1902: "Golden Wedd	ing Anniversary Ce	lebrated Yesterday"	
		N Company		
_				
Recommended for listing in the Nat Register Criteria Statement form.	ional Register of Historic Pl	aces. If checked, you	must attach a completed N	ational

# INVENTORY FORM CONTINUATION SHEET Town Property Address

CHELMSFORD


RCHIVES B. .... rivo

45 MAPLE ROAD

Area(s) Form No.

112


MASSACHUSETTS HISTORICAL COMMISSION MASSACHUSETTS ARCHIVES BUILDING 220 MORRISSEY BOULEVARD BOSTON, MASSACHUSETTS 02125



1907



side LefT



Rear

### INVENTORY FORM CONTINUATION SHEET

Town CHELMSFORD

**Property Address** 45 MAPLE ROAD

Area(s) Form No.

112

MASSACHUSETTS HISTORICAL COMMISSION MASSACHUSETTS ARCHIVES BUILDING 220 MORRISSEY BOULEVARD BOSTON, MASSACHUSETTS 02125

Alterations:

date

1981

additions in 2 sections to rear rear wall of ell removed cedar clapboard exterior left section:

floor: existing concrete slab; 3 new post footings

right section:

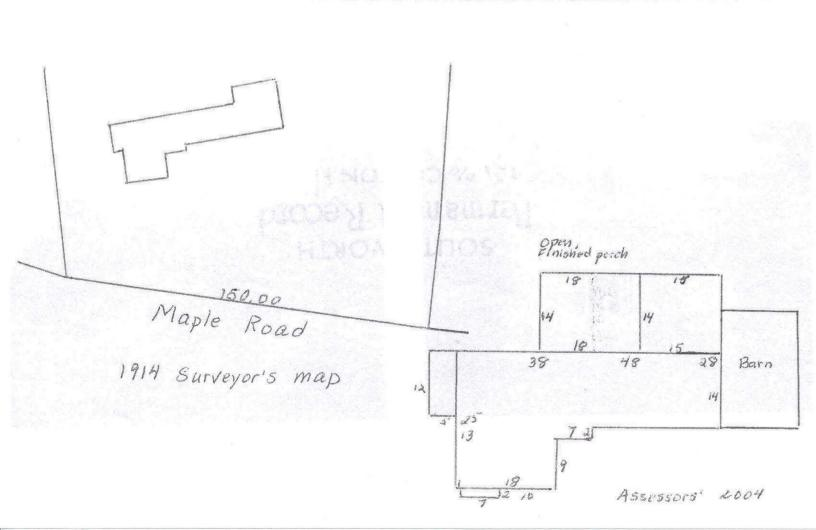
floor: new concrete slab

chimney: extends from rear wall

recent unknown 2 concrete steps replaced old steps: front entrance door to ell

center chimney of ell removed (see old picture)

main house chimney is immediately to left of ridge



AF	AA		1	n.	
43	IVI	ap.	le	K	oad

## Middlesex North District Registry of Deeds

Bk. 2134, pg. 127	Nov. 29, 1974	Estate of Harold J. Henkel to Steven A. & Sheila R. Burns, 1 Byrne Ave., Westford 44,455 sq. ft. & buildings: 45 Maple Rd., north side road Parcel A, 1974 Henkel plan, bk. 119, pg. 127A
Estate Harold J. Henkel Probate Docket #476112	Nov. 19, 1974	
Bk. 1115, pg. 441	May 23, 1949	Grace M. West, widow, Lowell to Harold J. & Mabelle F. Henkel 4 A & 147 sq. rods & buildings: 45 Maple Rd. same: Adams to West, 1930, Bk. 786, pg. 15
Bk. 786, pg. 15	Jan. 13, 1930	Effie A. Adams to Charles D. & Grace M. West, Lowell 4 A. & 147 sq. rods & buildings subject: 1 <sup>st</sup> 7 2 <sup>nd</sup> mortgage by Oscar Spalding \$1000 same: Robbins to Adams, 1911, bk. 474, pg. 375
Bk. 474, pg. 375	Sept. 7, 1911	Charles O. Robbins to Effie A. Adams 1. 4 A. & 147 sq. rods & buildings same: Lander to Robbins, 1910, bk. 448, pg. 347 2. land from will of father Benjmain O. Robbins
Bk. 448. pg. 347	Jan. 20, 1910	Ella M. Lander & Ada L. Parmenter, Waltham to Charles O. Robbins 1. ½ A. & buildings same: Sweetser to Fletcher, 1905, bk. 381, pg. 144 2. ½ A. land adjoining parcel 1 same: Sweetser to Fletcher, 1906, bk. 390, pg. 39
Bk. 381, pg. 144	August 4, 1905	Lorenzo Sweetser, Malden, to Lucinda V. Fletcher, Chelmsford ½ acre & buildings same: Benjamin O. Robbins deed March 17, 1898, Bk. 296, pg 451
Bk. 296, pg. 451	March 17, 1898	Benjamin Osgood Robbins, Chelmsford, to Lorenzo Sweetser, Westford ½ acre land

Compiled by Jane B. Drury

Where aunt Lucincha Fletcher leved 1907







