
## FORM B - BUILDING

MASSACHUSETTS HISTORICAL COMMISSION Office of the Secretary, State House, Boston



4. Map. Draw sketch of building location in relation to nearest cross streets and other buildings. Indicate north.

N	1954	1916
	1973	O'CANAL STATE
modern	modern	<i>\\ \\ \\ \\ \\ \\ \\ \\</i>
*/	modern	

DO NOT WRITE	IN	THIS	SPACE
USGS Quadrant_			
* ' ' ' ' ' ' ' ' ' ' ' ' ' ' ' ' ' ' '			
MHC Photo no.			

(over)

In Area no.	Form no.	
	258	

1.	Town Chelmsford	
	Address 85 High Street	
	Name A.B. Woodworth House	
	Present use single family dwelling	
	Present owner Richard C. Miller	
3.	Description:	
	Date 1883	
	Source tax/real estate valuation 1	.is
	Style	
	Architect	
	Exterior wall fabric aluminum siding	
	Outbuildings (describe) barn at rear	
	Other features many decorative window	
	panes - apparently original;	
	very little Altered see attached Date	
	Moved no Date	
5.	Lot size	
	One acre or less Over one acre 1.39	)
	Approximate frontage 311.02 ft.	ţ
	Approximate distance of building from street	
	ca 70 ft.	
6.	Recorded by Jane B. Drury	
	OrganizationChelmsford Hist. Commissi	on

_		A			<b>y</b>	
7.	Original owner (if known)_	Artemas B. & Luc	ia M. Woodw	vortn	-	
	Original use	dwelling				
	Subsequent uses (if any) ar	nd dates				
8.	Themes (check as many as	applicable)				
	Aboriginal Agricultural Architectural The Arts Commerce Communication Community development	Conservation Education Exploration, settlement Industry Military Political	/ s s	Recreation Religion Science/ invention Social/ humanitarian Transportation	p	
In	Historical significance (in June 1883 Lucia & Ar omon Parkhurst farm(;	temas Woodworth o	of Lowell p	urchased a po		
	r. Mr. Woodworth had					
Che The beh	lmsford. In 1887 the bolt tore off a few ind a mirror without	chimney of the hashingles from the breaking the gla	nouse was sine roof and ass. The following	lightly damag passed into llowing Aug.	ed by lightning the house & down lightning structure	wn
hou 190	thoroughly splinter se. In 1897 the Wood 5-1919 the property ducted a dye busines	worths sold the h was owned by Nett	ouse and mo	oved back to t Barbour. Mr	Lowell. Between Barbour	
sho ani mat	p & shed were locate line dyes were made, erials came from Ger iness, the ingredien	d in the barn bac with a business many, and as a re	ck of the hold of \$30,00 $\theta$ esult of Wor	ouse. Indelib or more per y rld War I he	le inks and ear. The raw went out of	
	house and 2 years 1					

& Mary Faulkner; their daughter Sally studied photography and converted part of the barn into a portrait studio. There was a beautiful garden near the house its location was sold off in the 1940s for a house site (89 High St.); the present owners filled in a pool, which once contained a fountain and beside

10. Bibliography and/or references (such as local histories, deeds, assessor's records, early maps, etc.)
Middlesex N. Dist. Red. Deeds:Bk.165,pg.238(1883);Plan Bk.66,plan 76
Waters, History of Chelmsford. 1917
Mrs. Margaret Mills; Miss Eleanor Parkhurst
Chelmsford Directory: 1905, 1911/12, 1915/16, 1919, 1922
Lowell Weekly Journal:July 8, 1887; Aug. 24, 188
Chelmsford Assessors' office records; tax lists; photo aerial map
Chelmsford Newsweekly: May 20, 1954

1875 Beers Atlas: 1889 Atlas

which stood willow trees.

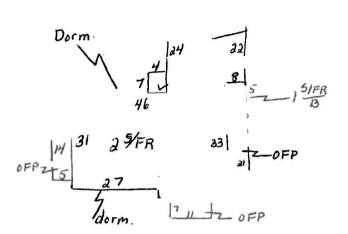
Community: Form No:

Chelmsford 258

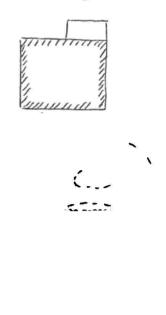
Property Name: A.B. Woodworth House

Indicate each item on inventory form which is being continued below

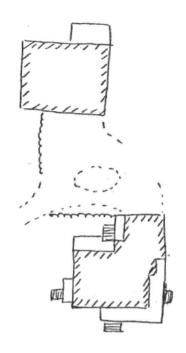
3. Altered



5/7/1971 Revaluation Card



June 1954 Plan B.84, plan 181



April 1926 Sept. 1941 Plan B.66, plan

1961 kitchen remodelled aluminum siding installed

1925-1950 period probably beautiful natural wood (interior) painted over white

# 85 High Street

1484, pg. 276	8/ 5/1960	Union National Bank, trustee, Lowell to Richard C. & Margaret M. Miller, Bedford \$28,500 1.39 acres & buildings thereon - Lot A1 (1954 plan) reserving: 1. use & maintenance of septic tank on Lot A-2 2. 1883 water rightd
1274, pg. 544	10/19/1954 title confirm- ation	Elmer R. Hill, Topsham, Maine, to Union National Bank, Lowell 8.59 acres & buildings thereon Lot A (1926 plan)
1243, pg. 399	10/23/1953	Elmer R. Hill, trustee, Topsham, Maine to Union National Bank, Lowell 8.59 acres & buildings thereon - Lot A (1926 plan)
Book 1118, pg. 91	6/24/1949	Donald A. Dunsford to Elmer R. Hill 8.59 acres & buildings thereon Lot A (1926 plan)
1012, pg. 213	8/23/1944	Luther W. & Mary M. Faulkner to Donald A. Dunsford 8.59 acres & buildings thereon - Lot A (1926 plan)
Bk. 728, pg. 102	9/ 3/1925	William & Rena B. Livingston to Luther W. & Mary M. Faulkner, Wilton, N.H. 10  2 lots: 1. 10 acres & buildings thereon - north side High St. 2. 2 acres pasture land - south side Framingham & Lowell R.R. reserving - water rights
612, pg. 408	9/19/1919	Nettie Olin Barbour to William & Rena B. Livingston, Lowell 2 lots: 1. 10 acres & buildings thereon & north side of High St., except portion deeded to Commonwealth in 1919. 2. 2 acres pasture land - south side Framingham & Lowell R.R.
Bk. 378, pg. 137	6/ 2/1905	Alice Poore, unmarried, to Nettie Olin Barbour 10 acres & buildings thereon - north side of High St. reservation - water rights

Bk. 344, pg. 308	6/10/1902	Middlesex Institution for Savings to Alice Poore, daughter of George Poore 6 acres & buildings thereon - north side of High St. reservation - water rights
Bk. 314, pg. 481	<b>11</b> /28/ <b>1</b> 899 Possession	Charles Dow, Newton, to Middlesex Institution for Savings
Bk. 302, pg. 57	10/18/1898 Mortgage	Charles Dow, Newton, to Middlesex Institution for Savings \$5500 6 acres & buildings thereon - north side of High Street
Bk. 302, pg. 50	10/18/1898	Fred H. Litchfield, unmarried, Boston, to Charles F. Dow, Newton \$10,000 6 acres & buildings thereon - north side of High Street reservation - water rights in Parkhurst deed
Bk. 302, pg. 49	10/18/1898 Correction deed	Paul F, Litchfield to Fred H. Litchfield, Boston premises described in Bk. 299, pg. 226, subject to 1883 Parkhurst water rights
Bk. 299, pg. 226	6/28/1898	Paul F. Litchfield to Fred H. Litchfield, Boston 8 acres - north side of High St. reservation - water rights
Bk. 292, pg. 485	10/ 1/1897	Lucia M. Woodworth to Paul F. Litchfield 8 acres - north side of High St. subject to - 1883 Parkhurst water rights
Bk. 165, pg. 238	6/30/1883	Solomon Parkhurst to Lucia M. Woodworth, Lowell \$1100 8 acres - north side of High St.

#### Lowell Weekly Journal

July 8, 1887 - Last Sunday afternoon the chimney of Mr. A.B. Woodworth's house on High street was struck and slightly damaged. The bolt tore off a few shingles from the roof and passed into the house and down behing a mirror without breaking the glass. Some of the family felt the shock, but were not otherwise injured.

Aug. 24, 1888 - In a figurative sense lightning cannot be charged with being "on the fence", it is too decisive in its methods for that. But Infirmity of purpose is not one of its weaknesses. But in the shower Friday noon it was literally on the fence against Mr. A.B. Woodworth's premises on High street. The palings and other wood work were pretty thoroughly splintered for a distance of 15 feet. Last summer a bolt struck the chimney.

### 85 High Street

#### Lowell Weekly Journal

Nov. 5, 1897 - Mr. A.B. Woodworth has sold his valuable estate on High street to P.F. Litchfield and next spring expects to remove to Lowell.

April 1, 1898 - Mr. & Mrs. A.B. Woodworth have removed to Lowell.

July 1, 1898 - William F. Hills, cashier of the Trader's National bank of Lowell, and family are at the "Woodworth" house in High street for the summer.

Mar. 14, 1902 - It is hoped that the estate in High street, formerly owned by A.B. Woodworth, will be sold and occupied this season. It is a spot "beautiful for situation" and should no longer remain unoccupied.

June 27, 1902 - Repairs are being made upon the "Woodworth" buildings in High street by the recent purchaser, George W. Poore, who is now with his damily at the seashore. They will return in August

June 13, 1902 - The property in High street, best known as the "Woodworth" estate, has been sold to Mr. George W. Poore of West Medford, who will occupy it at once. It will be very gratifying to the residents of the street to have this fine mansion tenanted once more.



