
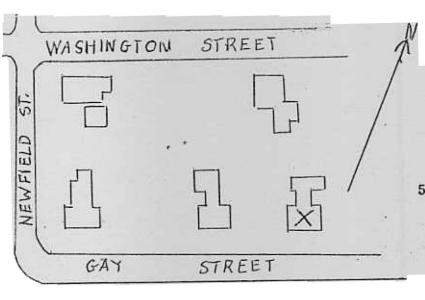
In Area no. North	Form no.
Chelmsford	135



4. Map. Draw sketch of building location in relation to nearest cross streets and other buildings. Indicate north.



DO NOT WRITE USGS Quadrant	IN	THIS	SPACE
			, restore
MHC Photo no.			

	L Chelmsford	
	Address 43 Gay Street	
	NameCharles Hyde House	
	Present use residence	
	Present owner Lawrence M. Joyce	
3.	Description:	
	Source deeds, map	
	Style	_
	Architect	
	Exterior wall fabric lapped clappoard	
	Outbuildings (describe)	
/		
	Altered see attached sheet Date	
	Moved no Date	
5.	Lot size:	
5.	Lot size: 8,550 s.f.	
5.	Lot size: 8,550 s.f.	

6. Recorded by Jane B. Drury Organization Chelmsford Historical Commission Date August 29, 1985

(over)

7.	Original owner (if known)			 Ì	
	Original use	residence	 		
	Subsequent uses (if any) and da	ates	 		
8.	Themes (check as many as ap	plicable)			
	Aboriginal Agricultural Architectural	Conservation Education Exploration/	 Recreation Religion Science/		

settlement

Industry

Military

invention

humanitarian

Social/

	Community development	X	Political	Transportation
9.	Historical significance (l	include	explanation of themes	checked above)

The Arts

Commerce

Communication

The first known owner of this residence was Gay, Silver & Co., the near-by machine shop. This company sold it in 1845 to one of its machinists, Abram W. Wentworth. ' It was Charles Hyde, however, who lived here with his family from 1847 until his death in 1902 at age of 82 years. Charles Hyde also was a machinist. In 1883 he installed in the house "his improved mechanical telephones." He willed the property to his brother George, who lived on Washington Street, and it was rented out until 1919, when Hyde heirs sold it to an overseer.

10. Bibliography and/or references (such as local histories, deeds, assessor's records, early maps; etc.) 1831 map, 1856 Walling's County Map, 1875 Beers Atlas, 1889 Walker Atlas. Middlesex No. District Reg. Deeds: Book 15, Page 515 (1845) "Chelmsford Eagle", 1883 Chelmsford Street Directories: 1893/99, 1905, 1919, 1922

Chelmsford Vital Records, Revaluation Records (1970)

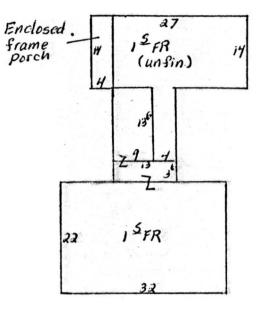
Insurance Maps of Lowell, Mass., including Dracut & North Chelmsford. Sanborn Map Co., N.Y.

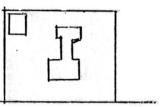
## INVENTORY FORM CONTINUATION SHEET

MASSACHUSETTS HISTORICAL COMMISSION Office of the Secretary, Boston

Community:	Form No:	
Chelmsford	135	
Property Name: Charles Hyd	le House	

Indicate each item on inventory form which is being continued below.





Insurance map revised 9/65 Sanborn Map Co., N.Y.



1889 Atlas 1875 Atlas

Revaluation Chart 11/9/1970

Staple to Inventory form at bottom

43 Gay Street

3k. 2450,	pg. 194	11/12/1980	Clifford Jones to Lawrence M. Joyce, 43 Gay Street \$36,000 8,550 sq. ft. & buildings - north side Gay St.
Middlesex # 475820	Probate	Will ca 1973	Priscilla B. Austin to Clifford Jones
Middlesex # 192744	Probate	Administ. 1933	Arthur W. Austin to Priscilla B. Austin
Bk. 668,	pg. 101	9/06/1922	John E. Johnson to Arthur W. Austin 8,550 sq. ft. & buildings - north side Gay St.
Bk. 608,	pg. 333	5/16/1919	Julia A. Hyde, widow, Adeline M. Hyde, unmarried, Minnie A. Blakeslee; & Charles E. Hyde, Detroit, Michigan , to John E. Johnson 8,550 sq. ft. & buildings - north side Gay St.
Middlesex # 58601	Probate	1902 Will	Charles Hyde to George Hyde
No.: B. 10 So.: B.499		2/27/1847	Abram W. Wentworth, machinist, to Charles Hyde \$875 8550 sq. ft. & buildings
No.: B. 1	5, p. 515	11/18/1845	Ziba Gay, Nashville, N.H.; Harvey Silver; Lincoln Drake, Easton - partners under Gay, Silver & Co. to Abram W. Wentworth 8550 sq. ft. & buildings - westerly side of Turnpike

Compiled by J. Drury, March 1985



43 Gay Street

8/7/2004 F. Merriam