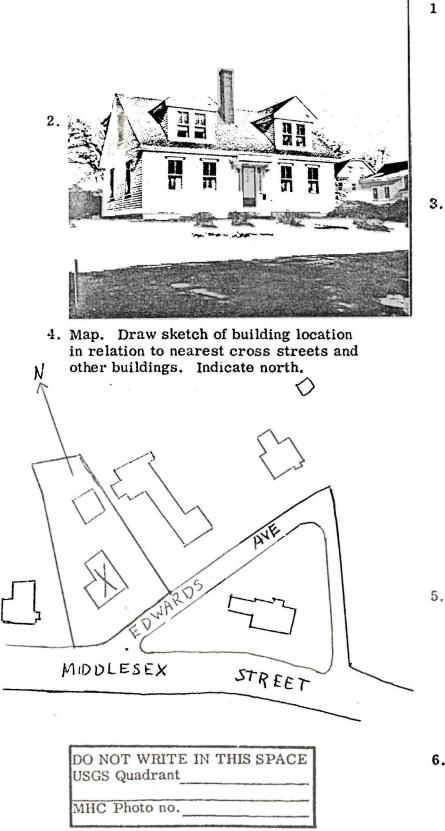
FORM B - BUILDING

MASSACHUSETTS HISTORICAL COMMISSION Office of the Secretary, State House, Boston



| | North Chelmsford 121 | | | | | |
|---------------------------|--|--|--|--|--|--|
| Town Chelmsford | | | | | | |
| | Address <u>2 Edwards Avenue (Place)</u> | | | | | |
| NameOliver Cummings House | | | | | | |
| Present use residence | | | | | | |
| | | | | | | |
| | Present owner Joseph H. & Mary E. Mercier | | | | | |
| 6 | Description: | | | | | |
| | Date <u>1844</u> | | | | | |
| | Source deeds, tax lists | | | | | |
| | Stylecape | | | | | |
| | Architect | | | | | |
| | Exterior wall fabric <u>lapped clapboards</u> | | | | | |
| | right rear of house Outbuildings (describe) 2 car garage:hip roof | | | | | |
| | Other features | | | | | |
| | | | | | | |
| | | | | | | |
| | Altered see attached Date | | | | | |
| | Moved <u>no</u> Date | | | | | |
| | Lot size: 13,285 sq. ft. | | | | | |
| | One acre or less x Over one acre | | | | | |
| | $\frac{1}{22.31} \text{ ft.: Middlesex St.}$ | | | | | |
| | 22.31 ft.: Middlesex St. Approximate frontage 97.28 ft.: Edwards Ave. | | | | | |
| | 22.31 ft.: Middlesex St. | | | | | |
| | 22.31 ft.: Middlesex St. Approximate frontage 97.28 ft.: Edwards Ave. Approximate distance of building from street ca 25 ft.:Middlesex St. ca 28 ft.:Edwards Ave. | | | | | |
| • | 22.31 ft.: Middlesex St. Approximate frontage 97.28 ft.: Edwards Ave. Approximate distance of building from street ca 25 ft.:Middlesex St. ca 28 ft.:Edwards Ave. Recorded by Jane B. Drury | | | | | |
| • | 22.31 ft.: Middlesex St. Approximate frontage 97.28 ft.: Edwards Ave. Approximate distance of building from street ca 25 ft.:Middlesex St. ca 28 ft.:Edwards Ave. | | | | | |

In Area no. Form no.

(over)

| 7. | Original owner (if known) | Oliver Cummings | ~~~~ |
|----|------------------------------------|-----------------|------|
| | Original use | residence | |
| | Subsequent uses (if any) and dates | 3 | |

8. Themes (check as many as applicable)

| Aboriginal | | Conservation | | Recreation | |
|-----------------------|---|--------------|--|----------------|---|
| Agricultural | | Education | | Religion | • |
| Architectural | | Exploration/ | | Science/ | |
| The Arts | | settlement | | invention | |
| Commerce | | Industry | | Social/ | |
| Communication | | Military | | humanitarian | |
| Community development | x | Political | | Transportation | |

9. Historical significance (include explanation of themes checked above)

In December 1843 Oliver Cummings purchased his house lot from Lincoln Drake, and the building was erected the following year. Little is known about Oliver; he was born in Dunstable in 1801 and died of pneumonia in North Chelmsford in 1880. A year and a half after his wife Rebecca died from cancer in 1861, he sold the house to Miss Mary Hollis, who remained here until her death in 1889. From then until 1930 it was under large mill ownership, first by George C. Moore, and later by the United States Worsted Corporation.

10. Bibliography and/or references (such as local histories, deeds, assessor's records, early maps, etc.)
1856 Walling's map; 1875 Beer's Atlas; 1889 Walker Atlas Chelmsford Town Clerk's, Assessors', real estate/valuation records <u>Dunstable Vital Records to 1855</u> Middlesex North District Registry of Deeds: BK. 15, pg. 302 (1843); Bk. of Plans 55, plan 7

1978 Aerial map; Insurance Maps of Lowell, Mass, including Dracut and North Chelmsford, published 1952 by Sanborn Map Company, New York

Mrs. Mary E. Mercier

1893 Drawing of North Chelmsford, by Geo. E. Norris, Brockton

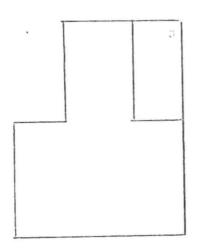
INVENTORY FORM CONTINUATION SHEET

MASSACHUSETTS HISTORICAL COMMISSION Office of the Secretary, Boston

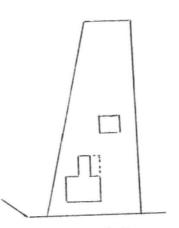
| Community: | Form No: |
|----------------------|-------------------|
| Chelmsford | 121 |
| Property Name: Olive | er Cummings House |

Indicate each item on inventory form which is being continued below

2, Altered



Sept. 23, 1970 Revaluation Card

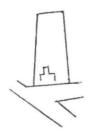


May 1952 Insurance map Sanborn Map. Co.

May 23, 1930 Book of Plans 55, Plan 7



1889 Walker Atlas



Porch: added between 1889 & 1930 Front dormers: added before 1893 Rear dormers: added between 1893 & 1954 Victorian hood over front entrance

1875 Beers Atlas

Staple to Inventory form at bottom

2 Edwards Avenue

| Bk. 1267, pg. 93 | 8/27/1954 | Herman E. Mills to Joseph H. & Mary E. Mercier 13,285 sq. ft. & buildings Lot 15 - 1930 U.S. Worsted plan subject: rights in 1930 Tetley deed |
|--|------------|--|
| Bk. 806, pg. 113 | 9/11/1931 | Elizabeth Tetley to Herman E. & Florence Mills 13,285 sq. ft. & buildings Lot 15 - 1930 U.S. Worsted plan subject: rights in 1930 Tetley deed |
| Bk. 791, pg. 422 | 6/14/1930 | Receiver, U.S. Worsted Corporation to Elizabeth Tetley 13,285 sq. ft & buildings Lot 15 - 1930 U.S. Worsted plan subject: right to passageway |
| Bk. 676, pg. 515 | 1/12/1923 | U.S. Worsted Company to U.S. Worsted Corporation all real estate: Lowell, North Chelmsford, Newton, Saugus |
| Bk. 464, pg. 50 | 3/01/1911 | Bessie L. Griffin, Buffalo, N.Y.; & George C. Moore, jr. to George C. Moore 2 lots: North Chelmsford 1. land & buildings - Wright Street 2. 10,838 sq. ft. & buildings - northerly side River Street |
| Bk. 216, pg. 133 | 3/01/1890 | Estate of Mary Hollis to Ella J. Moore \$1900 10,836 sq. ft & house: northerly side River St. |
| Bk. 34, pg. 357 | 5/15/1863 | Oliver Cummings to Mary Hollis, Tyngsboro 12,742 sq. ft. & buildings: on road to river |
| North: Bk. 15, p.302 South: Bk.448, p.164 | 12/09/1843 | Lincoln Drake, Easton, to Oliver Cummings, North Chelmsford 13,354 sq. ft. for a house lot |



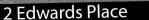




2 Edwards Place

11/20/2009 F. Merriam

01.30.2013 14:11



FIT

1/30/2013 G. Merrill

