
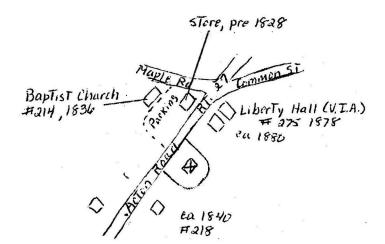
MASSACHUSETTS HISTORICAL COMMISSION Office of the Secretary, State House, Boston



4. Map. Draw sketch of building location in relation to nearest cross streets and other buildings. Indicate north.



DO NOT USGS Qu	WRITE adrant	IN	THIS	SPAC	E
MHC Pho	oto no				-

	223			
1.	Town Chelmsford			
	Address 326 Acton Road			
	Name "Doc" Harris House			
	Present use residence			
	1 family			
	Present owner Laurie J. Sheppard			
3.	Description:			
	Date Between 1831 - 1867			
	Source 1831 map; deeds			
	Style			
	Architect			
	Exterior wall fabric clapboard			
	Outbuildings (describe)			
	Other features beehive oven right of			
	fireplace; square Franklin			
	fireplace			
	Altered see attached Date			
	Moved Date			
5.	Lot size: 8200 sf			
	One acre or less Over one acre			
	Approximate frontage <u>ca 75 feet</u>			
	Approximate distance of building from street			
	ca 25 feet			
6.	Recorded by Jane B. Drury			
	Organization Chelmsford Hist. Commissio			
	Date November 21, 1983			

In Area no.

Form no.

(over)

7. Original owner (if known))
Original use	
Subsequent uses (if any) and dates	

8. Themes (check as many as applicable)

Aboriginal		Conservation	Recreation
Agricultural		Education	Religion
Architectural		Exploration/	Science/
The Arts		settlement	invention
Commerce		Industry	Social/
Communication		Military	humanitarian
Community development	X	Political	Transportation

9. Historical significance (include explanation of themes checked above)

This house was <u>probably</u> built around 1840 by Stillman Byam, who did live here for many years with his first wife, Mary Ann Carpenter. He was a wheelwright and carpenter. In 1845 & 1846 he taught at the Sunday School and was librarian of the South Chelmsford Baptist Church. On Aug. 30, 1862, on the same day as his nephew Daniel and as George Adams Byam, he enlisted for 9 months in Co. K, 6th Regiment of the Mass. Volunteer Infantry. He was mustered out June 3, 1863. Mary Ann died Feb. 1, 1864. In 1867 Stillman, then a mechanic, and his second wife, Delphia, were living in Lowell when the property was sold. He died in Lowell July 19, 1878 but is buried with his first wife in the South Chelmsford Heart Pond Cemetery.

early maps, etc.)
1831 map; 1856 map (Walling's); 1875 Beer's Atlas; 1889 atlas
Real estate valuation/tax records
Waters, "History of Chelmsford"
Edwin Colby Byam, "Descendants of George Byam (?-1680)"
Mrs. Elsie Bunce; Mrs. Laurie Sheppard
Chelmsford street directories
Revaluation charts: 5/27/1971, 4/20/1982
Middlesex N. Dist. Reg. Deeds: Bk. 55, pg. 223 (4/3/1867)

10. Bibliography and/or references (such as local histories, deeds, assessor's records,

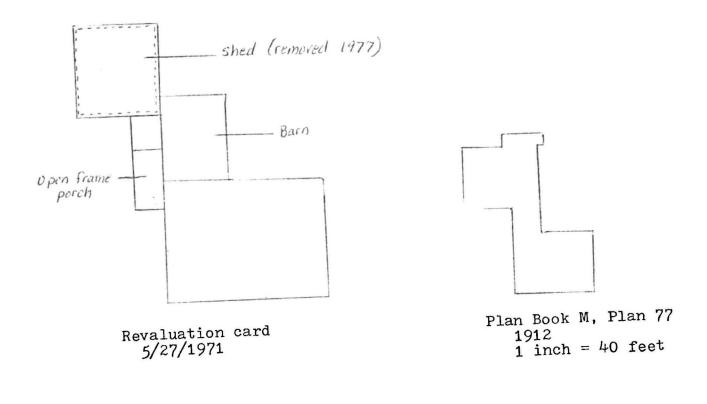
INVENTORY FORM CONTINUATION SHEET

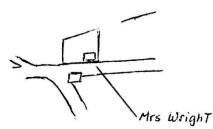
MASSACHUSETTS HISTORICAL COMMISSION Office of the Secretary, Boston

Community:		Form 22	
Property Name:	"Doc"	Harris	Hous

Indicate each item on inventory form which is being continued below.

3. Altered





1875 Beers Atlas

House probably had a center chimney originally

Staple to Inventory form at bottom

	2124,	pg∙	403	8/30/1974	Ruth F. Hoxie to Larry E. & Laurie J. Sheppard land with buildings thereon
	1176,	pg∙	356	8/27/1951	Charles A. & Edna H. House to Daniel W. & Ruth F. Hoxie land with buildings thereon
	1044 ,	pg∙	173	5/21/1946	James H. & Roberta E. Cofran to Charles A. & Edna H. House land with buildings thereon
	1016,	pg∙	127	11/13/1944	Middlesex Mutual Fire Insurance Co,, Concord to James H. & Roberta E. Cofran land with buildings thereon
	872,	pg∙	23	11/12/1935	John M. Cummings, widower, to Middlesex Mutual Fire Insurance Co., Concord land with buildings thereon
Bk.	792,	pg∙	111	6/26/1930	Daniel J. O'Donnell, Lexington, to John M. & Jeanette C. Cummings land with buildings thereon
	725,	pg∙	452	7/15/1925	Elijah D. Harris to Daniel J. O'Donnell, Lexington land with buildings thereon
Bk.	627,	pg∙	25	6/ 9/1920	Frank E. Bickford to Elijah D. Harris land with buildings thereon
Bk.	209,	pg∙	56	8/ 9/1889	George O. & Elizabeth P. Hutchins, Lowell, to Frank E. Bickford \$800 land with buildings thereon
	110,	pg∙	549	5/18/1875	l lot Mary A. Wright to Elizabeth P. Hutchins \$1500 land with buildings thereon 2 lots
	76,	pg∙	148	10/26/1870	Mason A. Wright, Chelmsford, & Granville E. Parker, Lowell, to Mary A. Wright, widow \$1100 land with buildings thereon
Bk∙	75 ,	pg∙	436	11/ 9/1869	Gilbert Parker, yeoman, Westford to E. Granville Parker & Mason A. Wright, both of Westford \$1000 land with buildings thereon

	-2-	
Bk. 56, pg. 223	4/ 3/1867	Stilman Byam, mechanic, Lowell to Gilbert Parker, yeoman, Westford \$900 Land with buildings thereon
*		
Bk. 178, pg. 489	1/ 4/1886 Mortgage	John E. Brown to Elizabeth P. Hutchins, Lowell \$950 Land with buildings thereon
Bk. 178, pg. 491	1/ 4/1886	George O. & Elizabeth P. Hutchins,Lowell to John E. Brown \$950 Land with buildings thereon Right of way - 10 ft. widerunning back from said road as far as the main part of said building formerly stood

Compiled by J. Drury, Nov. 1975



326 Acton Road

11/3/2006 F. Merriam





326 Acton Road

11/3/2006 F. Merriam